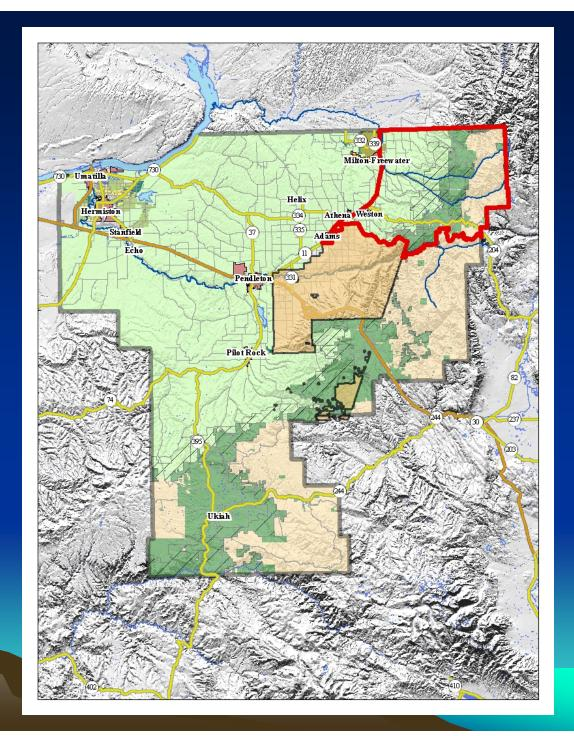
Goal 5 Application Blue Mountain Scenic View and Open Space Area

Report to Planning Commission

June 25, 2009

July 23, 2009

Umatilla County and the proposed Goal 5 Blue Mountain Scenic Area



Presentation Overview

Planning Process

Statewide Planning Goals
The Goal 5 Process and OAR
Requirements

Overview Existing Goal 5 Resources in East County

Summary of the Proposed Goal 5 application.

Land Use Planning

Statewide Planning Goals

 Goal 5 - Natural Resources, Scenic and Historic Areas, and Open Spaces

 Oregon Administrative Rules - Guidelines for recognizing a new Goal 5 resource.

Oregon Administrative Rules

- OAR 660-023-*0230*
- (1) For purposes of this rule, "scenic views and sites" are lands that are valued for their aesthetic appearance."
- (2) Local governments are not required to amend acknowledged comprehensive plans in order to identify scenic views and sites. If local governments decide to amend acknowledged plans in order to provide or amend inventories of scenic resources, the requirements of OAR 660-023-0030 through 660-023-0050 shall apply.

660-023-0030 Inventory Process

- (1) Purpose of the inventory process is to compile or update a list of significant Goal 5 resources. Steps:
- (a) Collect information about the resource.
- (b) Determine adequacy of the information.
- (c) Determine the significance of the resource sites.
- (d) Adopt a list of significant resource sites.

- (2) Collect information about Goal 5 resource sites (state, federal agencies, local process).
- (3) Determine the adequacy of the information. "Adequate" if it provides the location, quality and quantity of the resource as follows:
 - (a) Location or map of the site
 - (b) Information on quality of the resource relative to other known examples.
 - (c) Estimate the relative abundance or scarcity of the resource.

- (4) Determine the significance of Resource sites based on criteria in (a) through (c). To be based on:
 - (a) The quality, quantity and location information;
 - (b) Supplemental or superseding significance criteria set out in OAR 660-023-0090 through 0230 (other goal 5 resources).
 - (c) Any additional criteria adopted by the local government (n/a in Umatilla County).

(5) Adopt a list of significant resource sites. When a local government determines that a particular resource site is significant, they shall include the site on a list of significant Goal 5 resources adopted as a part of the comprehensive plan or as a land use regulation.

(Proposed Goal 5 resource would be added to existing list.)

(6) Local governments may determine that a particular resource site is not significant, provided they maintain a record of that determination. Local governments shall not proceed with the Goal 5 process for such sites and shall not regulate land uses in order to protect such sites under Goal 5.

Oregon Administrative Rules Part II

ESEE Decision Process 660-023-0040

(1) Local gov't shall develop a program to achieve Goal 5 for all <u>significant</u> resource sites based on an analysis of the economic, social, environmental and energy consequences that could result from a decision to allow, limit, or prohibit a conflicting use.

Administrative Rules Part II cont.

Steps in the ESEE Process

- (a) Identify conflicting uses;
- (b) Determine the impact area;
- (c) Analyze the ESEE consequences; and
- (d) Develop a program to achieve Goal 5(e.g. overlay zone or Ordinance Standards)

Administrative Rule Part III 660-023-0050

Programs to achieve Goal 5

(1) For each resource site, local governments shall adopt comp plan provisions and land use regulations to implement the decisions made pursuant [to the ESEE analysis]." Example is overlay zone or other regulation(s).

Summary Process for adoption of Goal 5 Scenic Resources

- Inventory
- Determination of Significance
- If significant, conduct ESEE Analysis.
- Develop Program to allow, limit or prohibit conflicting uses, based on ESEE analysis.

Table D-XVII (cont'd)

DESCRIPTION OF OUTSTANDING SITES AND VIEWS (Revised)

	Γ	QUALITY OF INTEREST			HOW ENJOYED				EVALUATION					
SITES OUALITIES OR POTENTIALS	GOAL & ANALYSIS	1 1 1 1 1 1 1		1 1 1 1 1 1 1 1 1 1 1 1 1 1 1 1 1 1 1	"Das Lation	Human / Fee		10 100	201	To Be May Incom				1/0/6/5
Minuchaha Mirry	14			х				ĺ		x	NO		Residences, Hobby Farms	Attractive Suburban Vistas
Cooney Lane	. 14			x						x	NO		Residences, Hobby Farms	Attractive Suburban Wistas
Westland School	14					x	х			x	NO	Industrial Area, Billboards	Possible Museum Historic	
McKay Reservoir	3С	х		х			x		х	x	NO	Summer draw-down	Recreation, Wildlife Refug	
Oregon Trail 7 7	14					х	х	x		x	bat.	Residential or Agriculture Development	Recreational	Public/ Private
Langdon Lake	3С	x	-	х			x			x	мд		Recreation Recreational Homesites	Private Forest Service Campgrot on Wes:
Umatilla Forks Forest Campgrounds	1.6	x		x					x	x		Logging Operations	Camping Fishing Hiking	U.S.F.S. Managed
Cabbage Hill Vista	1A		x	x				x			х		Picknicking	On Indian Reservation
Squaw Creek Vista	,1A		x	x		Service Company		х			x		Picknicking	On Indian Reservation
Table Rock Lookout Tower	14		x	x			+	x			+ 0		U.S.F.S. Fire Lookout Tower	In National Forest
High Ridge Lookout	1.6		х	х				х					U.S.F.S. Fire Lookout Tower	In National Forest
Goodman Ridge Lookout	1A		х	х				х					U.S.F.S Fire Lookout Tower	In National Forest
Earnest S. Haney Vista	3C		х .	х				x			х	Logging Activities	Picknicking	
		-							-:-			-		
State Highway 204	3С			х				х	х	х		Recreational Homesites	Important Transportation Route	Scenic Highway
Elephant Rock	3C		х				х				NO		Historic	

D-106

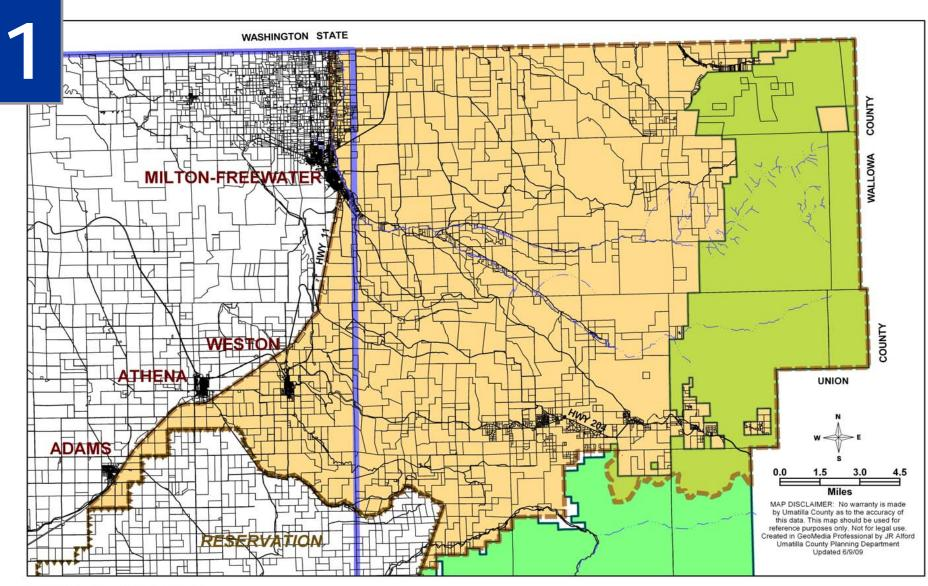
Inventory of "Outstanding Sites and Views" from Technical Report, pages 105 - 106

	Table I	>-XVII	
	DESCRIPTION OF OUTSTAN	NDING SITES AND VIEWS	(Revised)
П	QUALITY OF INTEREST	HOW ENJOYED	
1 1		he could	

		qui	15.511	U1 1	HILL									
SITES OUALITIES OR POTENTIALS		Noter	1 %	The state of the s	" Cornellon	Homen	Ι.	10 100 1000	To Transfer	To Be Through	X Develop Best.		10011(000) 100 100 100 100 100 100 100 100 100	Motes
(Hat Rock	3C	х	х	х			х	х		х		Adjacent Residential Dev.	State Park Historic Site	
Wallula Gap	3A	х	х		х		х		x		Perties	Potential Development . Aggregate	Recreational Development	Scenic Highway
Lake Wallula	3С	х					x			х	Percies		Power, Recreation, Transportation	
McNary Dam	14	х				х	х				х			
Lake Umatilla	3С	х					х	4000		х	х		Power, Recreation, Transportation	
Dam Viewpoint	1.4	х	х			х		х			х	Urban Development		In UGB
Cold Springs Reservoir	3С	х		x			х	x		x	NO	Summer Drawdown	Irrigation, Wildlife Refuge	
Umatilla River downstream from Highway 207	1.6	х		x			x			x	NO	Summer Low Flow	Irrigation, Fishing	Pleasant Rural Vistas
Umatilla/Echo Meadows	1.6	х		х			х			×	NO		Floodplain, Agriculture	Pleasant Rural Vistas
Umatilla River upstream from Echo	1.4	x	х	x					x		NO			
Canalsle	1.4	х					х	x		x	NO	Liability Concerns, Seasonal Flows	Irrigation	
Unatilla Butte	1A		х		х		х	x			NO	Municipal Reservoir, Nearby Indus- try Billboards		BLH
Hermiston Butte	1A		x		x		х	х			NO		Radio Towers, Microwave Relay	In City
Emigrant Butte	14		x		х		x	х			NO	Nearby Feed Lots		Private
Service Buttes	FÍA		x		x		×	x			NO	Hard to Distinguish	Grazing	Private
Columbia District	IV			х			х		х	х	NO		Residences, Bobby Farms	Pleasant Suburban Vistas
Westland District	1A			x			×		х	х	NO		Agriculture, Residences	Pleasant Suburban Vistas

List of Maps

- 1. Goal 5 Proposed Area
- 2. CWR Overlay Zones
- 3. Natural Areas Overlay Zones
- 4. Archeological Sites Overlay Zones
- 5. Indian Cultural Resources
- 6. Scenic Views Map
- 7. All features



GOAL 5 PROPOSAL BLUE MT SCENIC VIEW AREA UMATILLA COUNTY, OREGON

Proposed Goal 5 Area

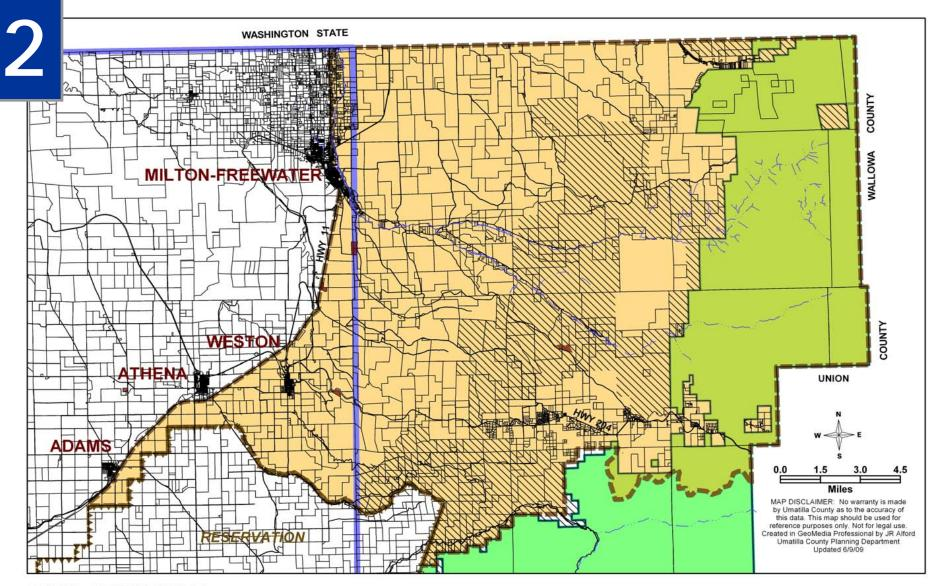
Wind Energy Generation Area (OAR 345-001-0220)

LAAAAA

Reservation Boundary



National Forest



GOAL 5 PROPOSAL BLUE MT SCENIC VIEW AREA UMATILLA COUNTY, OREGON OVERLAY ZONES

Proposed Goal 5 Area

Wind Energy Generation Area (OAR 345-001-0220)

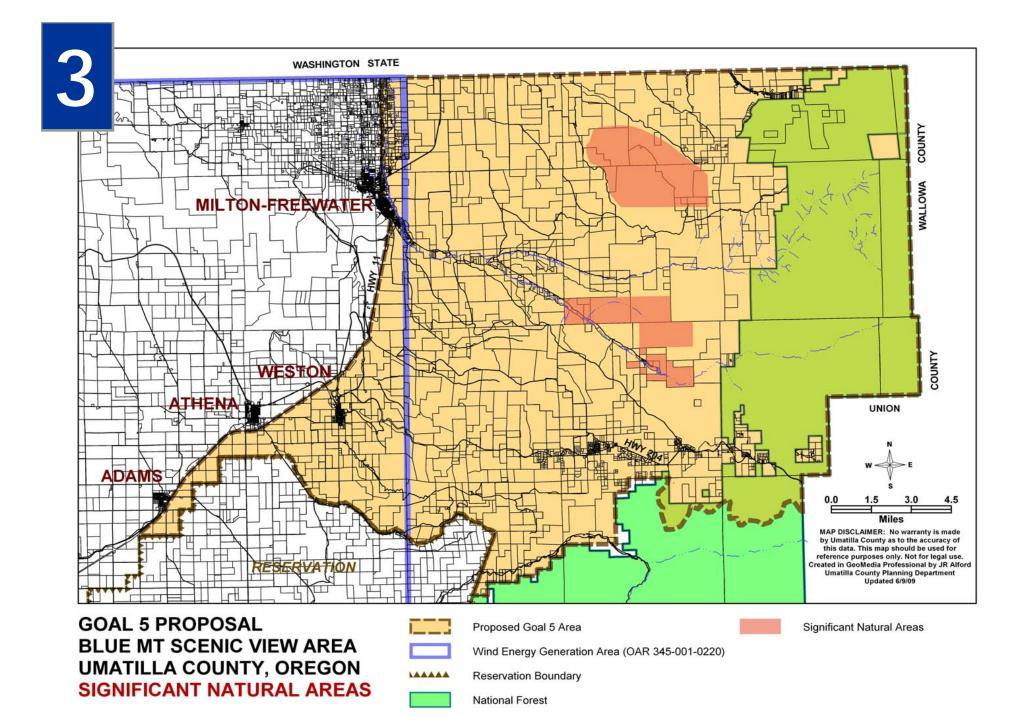
Critical Winter Range Overlay Zone

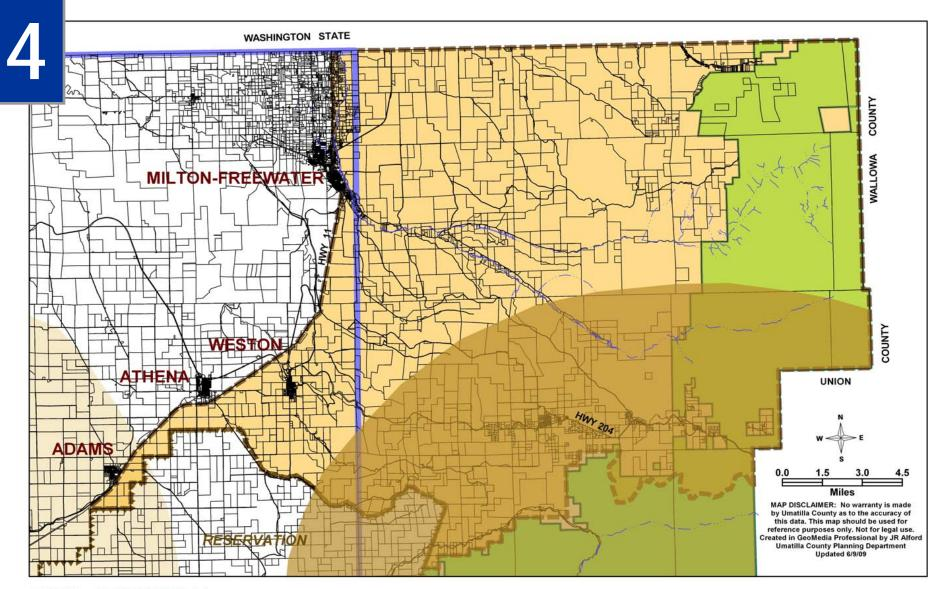
Reservation Boundary



National Forest

Aggregate Resource Overlay Zone





GOAL 5 PROPOSAL
BLUE MT SCENIC VIEW AREA
UMATILLA COUNTY, OREGON
ARCHEOLOGICAL SITE DENSITY

Proposed Goal 5 Area



High Density Area

Medium Density Area

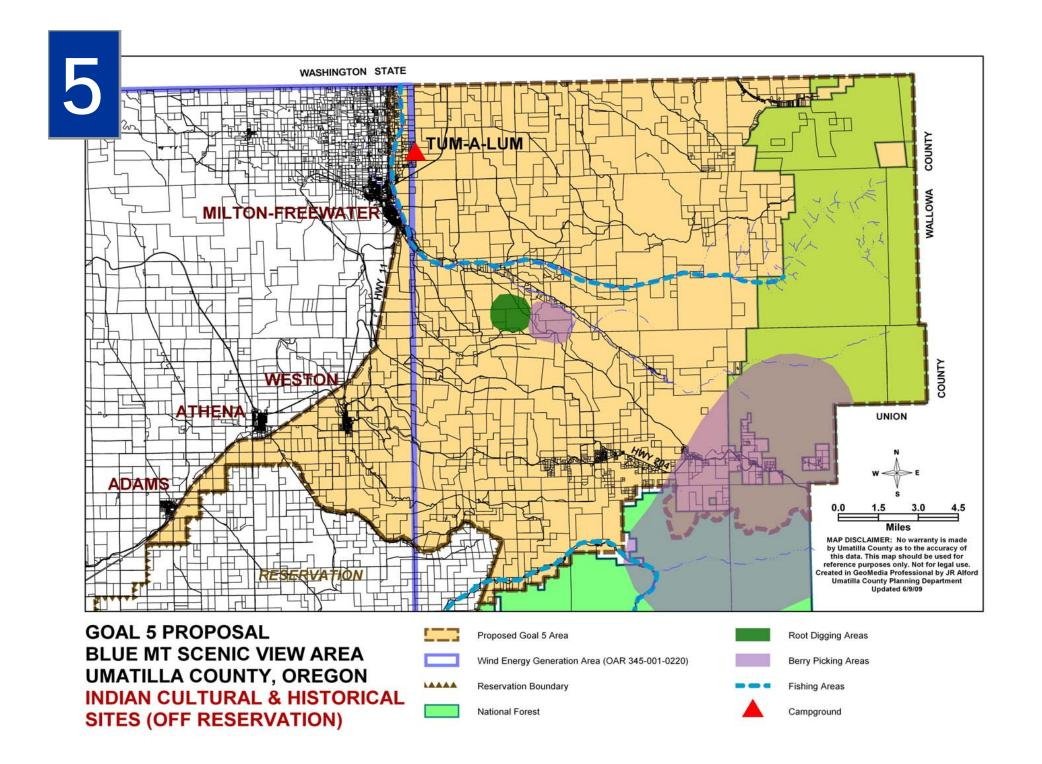
-

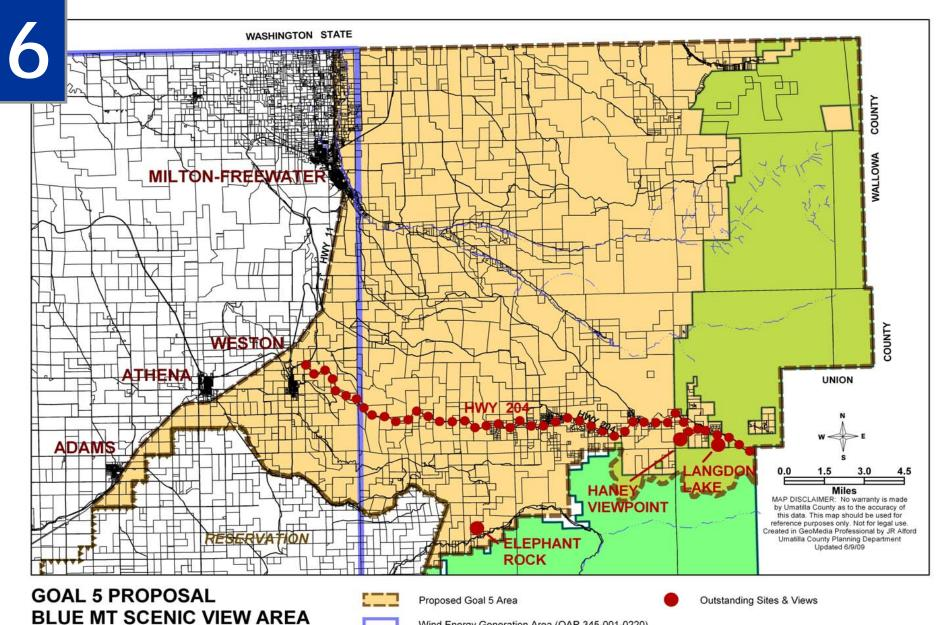
Reservation Boundary

Wind Energy Generation Area (OAR 345-001-0220)



National Forest





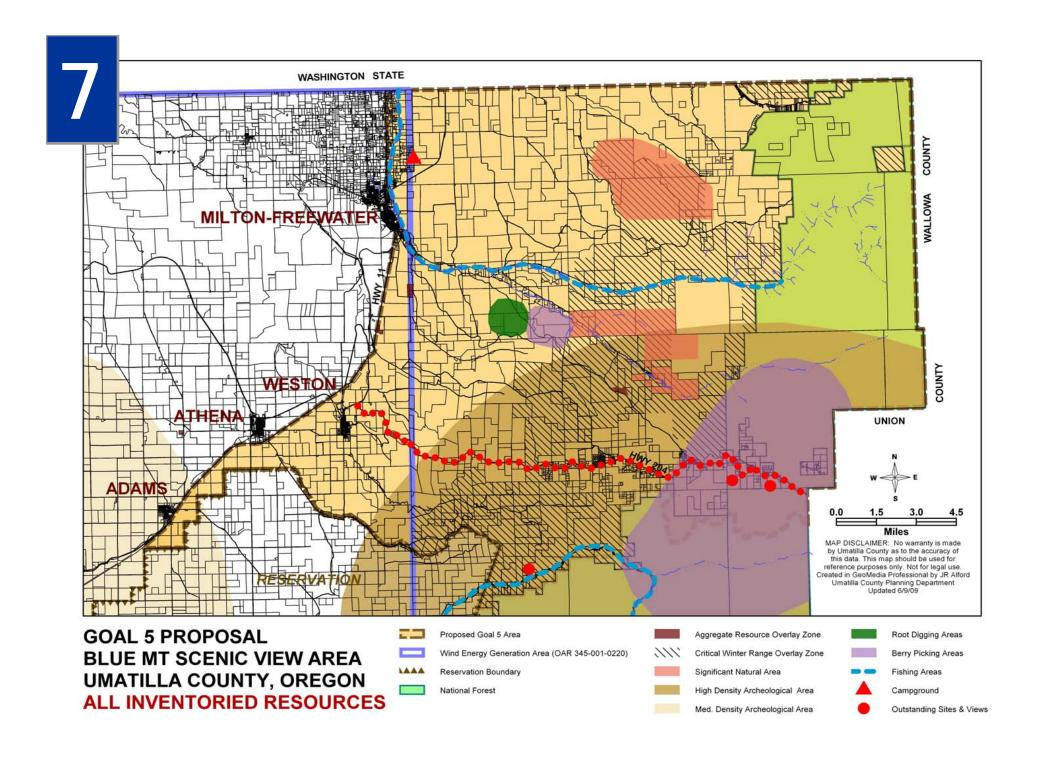
GOAL 5 PROPOSAL
BLUE MT SCENIC VIEW AREA
UMATILLA COUNTY, OREGON
OUTSTANDING SITES & VIEWS

Proposed Goal 5 Area

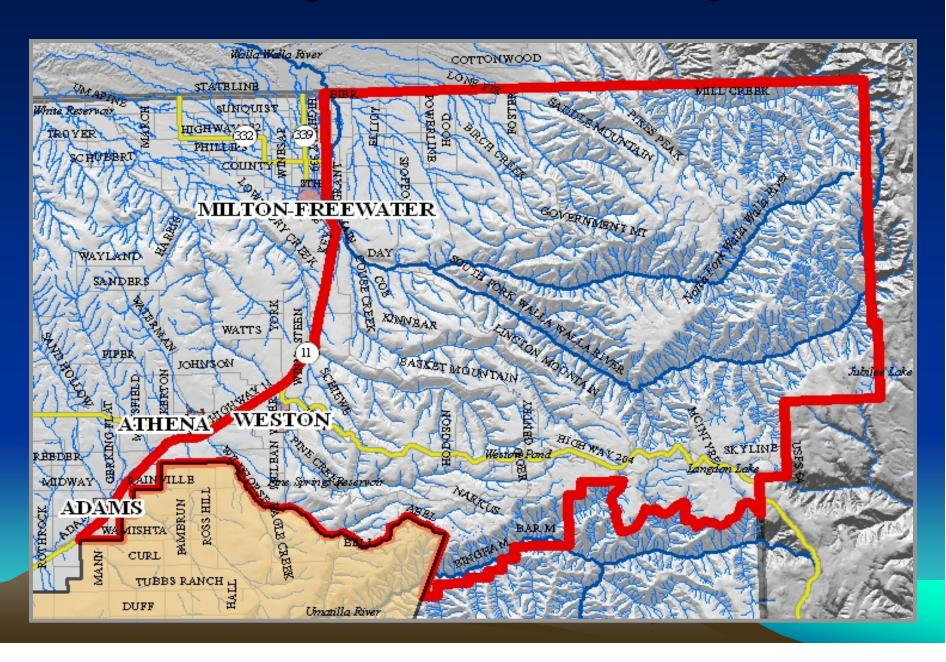
Wind Energy Generation Area (OAR 345-001-0220)

Reservation Boundary

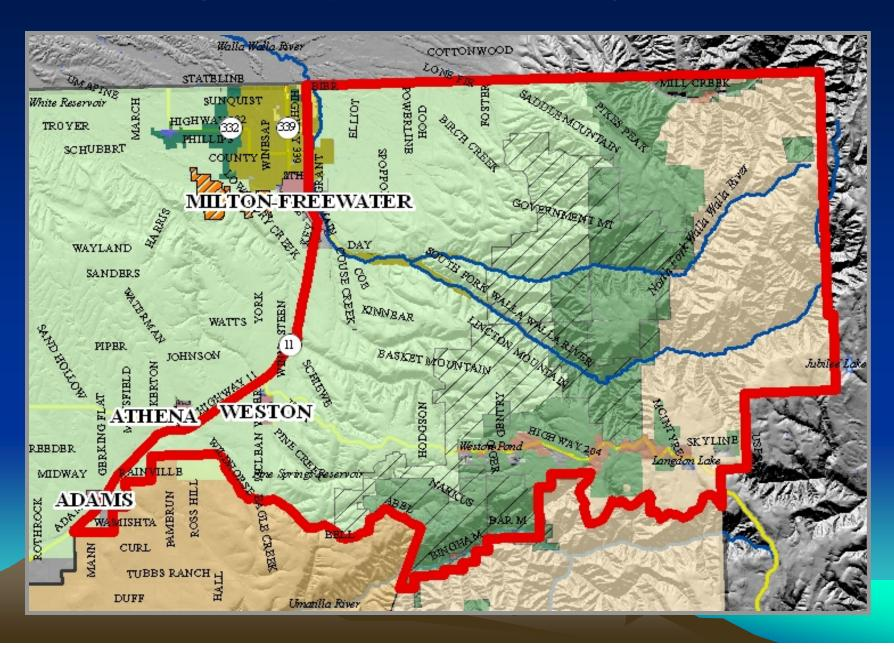
National Forest



Drainages and Waterways



Topography and Zoning



Proposed BMSVOS

Review of application

Part I - Inventory and Analysis (0030)

- Part II - ESEE Analysis (0040)

- Part III - Proposed Overlay Zone (0050)

Summary of Steps for Commission

- Evaluate the data submitted. (0030)
- Determine if area should be considered significant. (Boundaries of area may be modified).
- Review ESEE Analysis (modify or accept). (0040)
- Make decision on whether or not to protect the resource. If yes, consider overlay zone (modify or accept). If no, no further action. (0050)
- Recommendation to Board of Commissioners

Next Steps

Discussion among Planning Commission

- Questions, discussion, direction to staff
- Presentation by Applicant
- Public Testimony
- Continue hearing to July 23rd at Pendleton Convention Center. August hearing??
- Board of Commissioners hearing Sept 22
- Appeal to State (?)

July 23, 2009

	Goal 5 Resources		n Northeast region* Goal 5 Map (#7)	7/17/2009	OAR	
Resource Name	Goal 5 Category	Comp Plan	Tech Report	Ordinance	Division	
not specific	Riparian Corridors			100' setback	23 only	
numerous	Wetlands	policies 8, 9	D-27- D-31 Table D-XI(a)	setback, DSL permit	16 and 23	
Walla Walla River, other	Wildlife Habitat	Policies2,3,5	D-5 - D-27	CWR Overlay	16 and 23	
Not specific	Endangered Species	Same as Wild	llife Habitat		16 and 23	
n/a	Federal Wild & Scenic Rivers				23 only	
n/a	Oregon Scenic Waterways				23 only	
n/a	Groundwater Resource	ces			23 only	
n/a	Oregon Rec Trails				23 only	
Blalock Mtn & Flume Canyon	Natural Area	3C site	"to remain undistrubed"	Natural Area Overlay Zone	16	
Upper Cottonwood Creek	Natural Area	3C site	"to remain undisturbed"	Natural Area Overlay	16	
South Fork WallaWalla	Natural Area	3C site	"to remain undisturbed"	Natural Area Overlay	16	

Resource Name	Goal 5 Category	Comp Plan	Tech Report	Ordinance	OAR Division
n/a	Wilderness Areas	ui-	**		23 only
3 sites in area	Min & Aggregate	3C sites	"limit conflicting uses"	outright use	16 and 23
none identifed	Energy Sources		"adequate info not available	' 152.617(HHH) -wind Utility Facility - other	16 and 23
Archeological site Density Indian cultural & hist sites	Historic Resources	Policy 24, 26	density map	HAC Overlay Zone	16 and 23
	Open Space	policy 1 limit devel to e	existing developed areas		16 and 23
	Scenic Views & Sites	VIII-15 Policy	20		16 and 23
Highway 204		3C	Inventory Table D-XVII		16
Langdon Lake		3C	Inventory Table D-XVII		16
Haney Viewpoint		3C	Inventory Table D-XVII		16
Elephant Rock		3C	Inventory Table D-XVII		16