AGENDA ITEM FOR ADMINISTRATIVE MEETING () Discussion only (X) Action

FROM (DEPT/ DIVISION): County Counsel

SUBJECT: Road Vacation

Background:	Requested Action:
The County received a petition from property owners adjacent to Center Street to vacate a portion of the unimproved Public Road. Since all of the adjoining property owners signed the petition, a public hearing is not required. A Road Vacation Report is submitted from the Public Works Department, recommending that the portion of the road be vacated. The petition is before the Board for consideration.	Adopt Order No. RD2022-06

ATTACHMENTS: Report; Proposed Order

****************For Internal Use Only**********

Checkoffs:

Action taken:

Follow-up:

UMATILLA COUNTY LOCAL ACCESS ROAD <u>CENTER STREET</u>

Road Vacation Report

Umatilla County Public Works Department

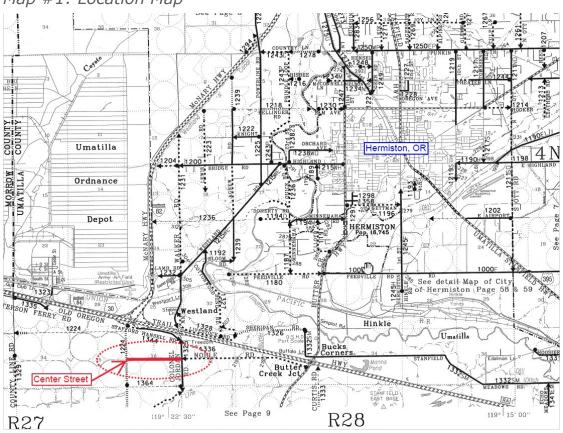


ROAD DETAILS	1-2
Location of proposed vacation	1
Map #1: Location map	1
Road history and details	2
Map #2: Area Proposed for Vacation	2
EXAMINATION OF PROPERTY	3-5
Description of ownership and property uses	3
Map #3: Aerial Image	4
Assessment of public intereset	4
Department recommendation	4-5
ATTACHMENTS AND SUPPORTING DOCUMENTS	5-9
Road vacation petition	6-7
Road establishment documents	8-9

ROAD DETAILS

LOCATION OF PROPOSED VACATION

Center Street is located approximately 5 miles southwest of Hermiston, Oregon, one mile west and 0.5 miles south of the intersection of Interstate 84 and Colonel Jordan Road. Center Street runs east and west through the center of Section 36, Township 4 North, Range 27 East, W.M. That portion proposed for vacation lies between Lot 3, Block 2, and Lot 2, Block 3 of the Plat of Meadow Valley.

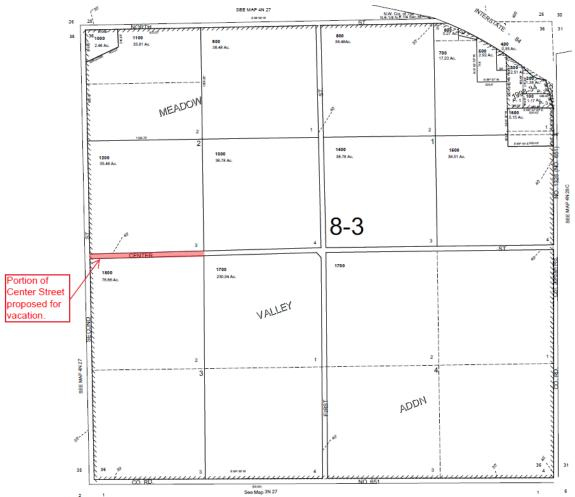


Map #1: Location Map

ROAD HISTORY AND VACATION DETAILS

Center Street was dedicated to the public at a width of 30 feet per the Plat of Meadow Valley in 1910. The Plat of Meadow Valley was surveyed by John Kimbrell, County Surveyor, in January of 1910, and the plat was subsequently filed for record in April of 1910. That portion proposed for vacation is outlined in red as shown below in Map #2. Petitioners are the owners of 100% of the abutting property (tax lots 1200 & 1800). Petitioners state the road has not been used or developed outside of normal farming operations. The vacation area is proposed to be mined, with the remainder of Center Street proposed to serve the mining operation.





EXAMINATION OF PROPERTY

DESCRIPTION OF OWNERSHIP AND PROPERTY USES

Center Street remains undeveloped and unused by the general public. There are currently primitive dirt roads that traverse the general vicinity of the record location of Center Street, and it appears these roads are used for farming activities only.

The east side of Center Street (at its intersection with Colonel Jordan Road) is gated at various times of the year and access from the north, south, or west can only be accomplished by traveling primitive farm roads or undeveloped rights-of-way.

Tax Lot 1200 to the north and Tax Lot 1800 to the south are the only abutting properties along that portion of Center Street proposed for vacation. Ownership is vested in Girth Dog, LLC (Petitioner) for both of the abutting lots.

Utilities may exist within the property proposed for vacation. There are no visible signs or markers on site; however, area pivots and irrigation pumps indicate possible underground power and irrigation.



Map #3: Aerial Image

ASSESSMENT OF PUBLIC INTEREST

Center Street is not actively used by the general public. The road is primitive, not easily accessible, and traverses through irrigated farmland. County roads Stafford Hansell Road and Colonel Jordan Road provide through routes for the traveling public in this area. The area is zoned EFU making future development and the need for small road networks impactable. We find the vacation request as described in the petition to be in the public interest.

DEPARTMENT RECOMMENDATION

Public Works recommends granting vacation contingent upon petitioners providing verification that no utility facilities (public or private) will be impacted by this vacation. If existing utilities are present, it is recommended that the petitioners work with the utility companies/owners to address any conflicts prior to granting the vacation request.

ATTACHMENTS AND SUPPORTING DOCUMENTS

ROAD VACATION PETITION (SEE FOLLOWING PAGES 6-7)

WE, CRAIG AND JANNA COLEMAN, PETITION THE BOARD OF COUNTY COMMISSIONERS OF UMATILLA COUNTY TO VACATE A PORTION OF CENTER STREET AS DEDICATED ON THE PLAT OF MEADOW VALLEY, MORE PARTICULARLY DESCRIBED AS FOLLOWS:

That portion of Center Street found in Block 2 Lot 3 and Block 3 Lot 2 as shown on the Plat of Meadow Valley (1910) otherwise described as that portion of Center Street that abuts Tax Lot 1200 to the south and Tax Lot 1800 to the north, both of Assessor's Map 4N 27 36. See attached drawings.

1

Petitioners are the owners, as shown in the records of Umatilla County, of property abutting the property proposed to be vacated. Those properties are tax lot 1200 and 1800 of Assessor's Map 5N 27 36. Petitioners are the only persons particularly affected by the proposed vacation of the property. No person uses the property to be vacated in any respect, to include no person uses the property to be vacated as their access in whole or part.

11

No portion of the property proposed to be vacated is situated within the corporate limits of any city.

Ш

The circumstances that justify granting a vacation of the described property are:

- The roads dedicated to the public on the Plat of Meadow Valley, recorded in 1910, have never been built or used except for the most easterly road running north and south that is known today as Colonel Jordan Road, not proposed to be vacated.
- The portion of Center Street that this petition seeks to vacate was never built and has been for many years part of a farming operation that has long occurred on property owned by the petitioners.
- The proposed road vacation only addresses the part of Center Street that abuts the subject properties identified above.

The reason for requesting this vacation is that the subject road segment of Center Street has not been developed as a road. Rather Stafford Hansell Road and Colonel Jordan Road serve this area, and the area proposed to be vacated is proposed to be mined. The portion of Center Street not proposed for vacation is identified to support the proposed mining operation.

We, Craig and Janna Coleman, hereby request that the Board of County Commissioners consider this petition for vacation of public property and that an order be entered vacating the property more particularly described above.

Dated this _____ day of ______ 2022.

6-9-22 DATE

Craig Coleman 33896 E Walls Road Hermiston, Oregon 97838

CMan 6-9-2022 Ulanna L / CM

Janna Coleman 33896 E Walls Road Hermiston, Oregon 97838

DATE

CERTIFICATION

On this <u>**4th</u>** day of <u>**June**</u>, 2022, before me, the undersigned, Craig Coleman, personally appeared, known to me to be the identical individual described in and who executed the same freely and voluntarily.</u>

IN TESTIMONY WHEREOF, I have hereunto set my hand and affixed my official seal the day and year last written above.

STATE OF OREGON (CYON) SS COUNTY OF	OFFICIAL STAMP JENNIFER MAE BERRY NOTARY PUBLIC-OREGON COMMISSION NO. 1007302
NOTABY PUBLIC FOR OREGON	MY COMMISSION EXPIRES JANUARY 24, 2025
My Commission Expires 1/24/2025	

CERTIFICATION

On this <u>day of</u> day of <u>day</u>, 2022, before me, the undersigned, Janna Coleman, personally appeared, known to me to be the identical individual described in and who executed the same freely and voluntarily.

IN TESTIMONY WHEREOF, I have hereunto set my hand and affixed my official seal the day and year last written above.

STATE OF OREGON COUNTY OF UMA

NOTARY PUBLIC FOR OREGON



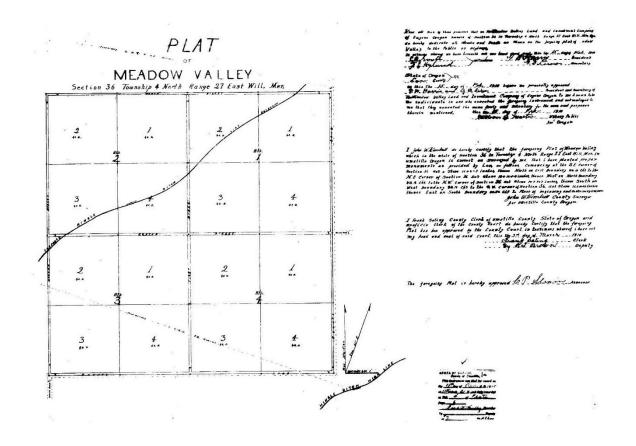
My Commission Expires 9-24-2022

Center Street Road Vacation

Q

Craig and Janna Coleman

Page 2 of 2



RECORD OF SURVEY No. 303 meadow Valley Lond and Investment - er Jonuary 30 1910 Chains Links brumencing at the DE corner of Seo 36 J 4N B 27 & WM Hance west on South Boundary Me, 36 80 32 the come of Ses1-2-35 \$36 How bast on Jue line 20 08 Set Post for 116 cm 40 16 " " " " " He fee cone 6024 " 116 cm 8032 to 06 on sec 36 these watton Gast by sec. 36 2006 set '116 er fort-40 12 the 14 peace on 6 by pe 36 60 18 Jet 16 cm fort 80 24 The Corre of \$\$30-31-25 \$36 at This Print I let None 20 +10+8 in Place of Post There wer het ses 25 436 20 04 let lost fullo ene 40 08 het port for 14 he en 6012 Act Post for 116 ence 80 16 The cnee to sec, 25-26-35\$ 36 fet Howe are post for over These South fet fes 35 \$ 36 our June line 2003 Set Post for 116 en 4006 un a 14 Jea, ene 60 \$\$ " 16 care 8012 Ho come to ses 1-2-35 \$ 36 I now proceed to Subdivide 10,36 by allegrement into 40 asre Frances bitting Past 4+4 inches 3 feet long laying out 30 fort Street & X W and N & S Threyh Calo of bee 36 alter leaving sofert on NS & WW sides for 1/2 of Broads , but & Bits are Blogde NO.1 N & 14 Ble NO.2 NW 14 Belle NO.3 5 W 14, Bele 100.4 D & 14 With last Howhere 1-2-3-4 in Each Ale John Wheimbell count portegn John Whimbell count porrego

THE BOARD OF COMMISSIONERS OF UMATILLA COUNTY

STATE OF OREGON

In the Matter of Vacation of) Center Street, Meadow Valley,) Order No. RD2022-06 an Unimproved Public Road)

WHEREAS, in accordance with ORS 368.341(1)(c), the Umatilla County Board of Commissioners received and accepted a petition to vacate a portion of Center Street, an unimproved Public Road, dedicated as part of the Meadow Valley Plat in 1910, located on the North line of Northwest Quarter of Southwest Quarter of Section 36, Township 4 North, Range 27, between Lot 3, Block 2, and Lot 2, Block 3, Meadow Valley Addition, which petition had been signed by all of the owners of the property abutting the road, and

WHEREAS, the Public Works Department has prepared a report on the petition, and

WHEREAS, the Director of Public Works, after reviewing the proposed action, has recommended that approximately 1,300 feet of the road be vacated, and

WHEREAS, ORS 368.351 allows a county governing body to vacate public property without holding a public hearing if the petition to vacate contains signatures of 100 percent of owners of property abutting a proposed vacation.

NOW THEREFORE, the Board of Commissioners finds and orders that:

1. It is in the public interest to vacate a portion of Center Street, an unimproved Public Road, 40 feet in width, dedicated as part of the Meadow Valley Plat in 1910, as described below.

2. The following portion of the Public Road identified as Center Street is vacated:

Commencing at the Northwest corner of Lot 2, Block 3, Meadow Valley; thence North 40 feet to the South line of Lot 3, Block 2, Meadow Valley; thence East along the said South line of Lot 3 to the Southeast corner of said Lot 3; thence South 40 feet to the Northeast corner of Lot 2, Block 3, Meadow Valley ; thence West along the North line of said Lot

Order No. RD2022-06 - Page 1 of 2

2 to the point of beginning. All being in Umatilla County, Oregon. Subject to any existing utilities located within the vacated area.

3. Ownership of the vacated right of way shall vest as allowed in ORS 368.366(d) in the owner of the land abutting the vacated property by extension of the abutting property boundaries to the center of the vacated property.

DATED this 9th day of November, 2022.

UMATILLA COUNTY BOARD OF COMMISSIONERS

John M. Shafer, Chair

Daniel N. Dorran, Commissioner

George L. Murdock, Commissioner

ATTEST: OFFICE OF COUNTY RECORDS

Records Officer